



Surveying, Town Planning & Spatial Services. GOLD COAST | BRISBANE | SUNSHINE COAST | IPSWICH

www.bennettandbennett.com.au

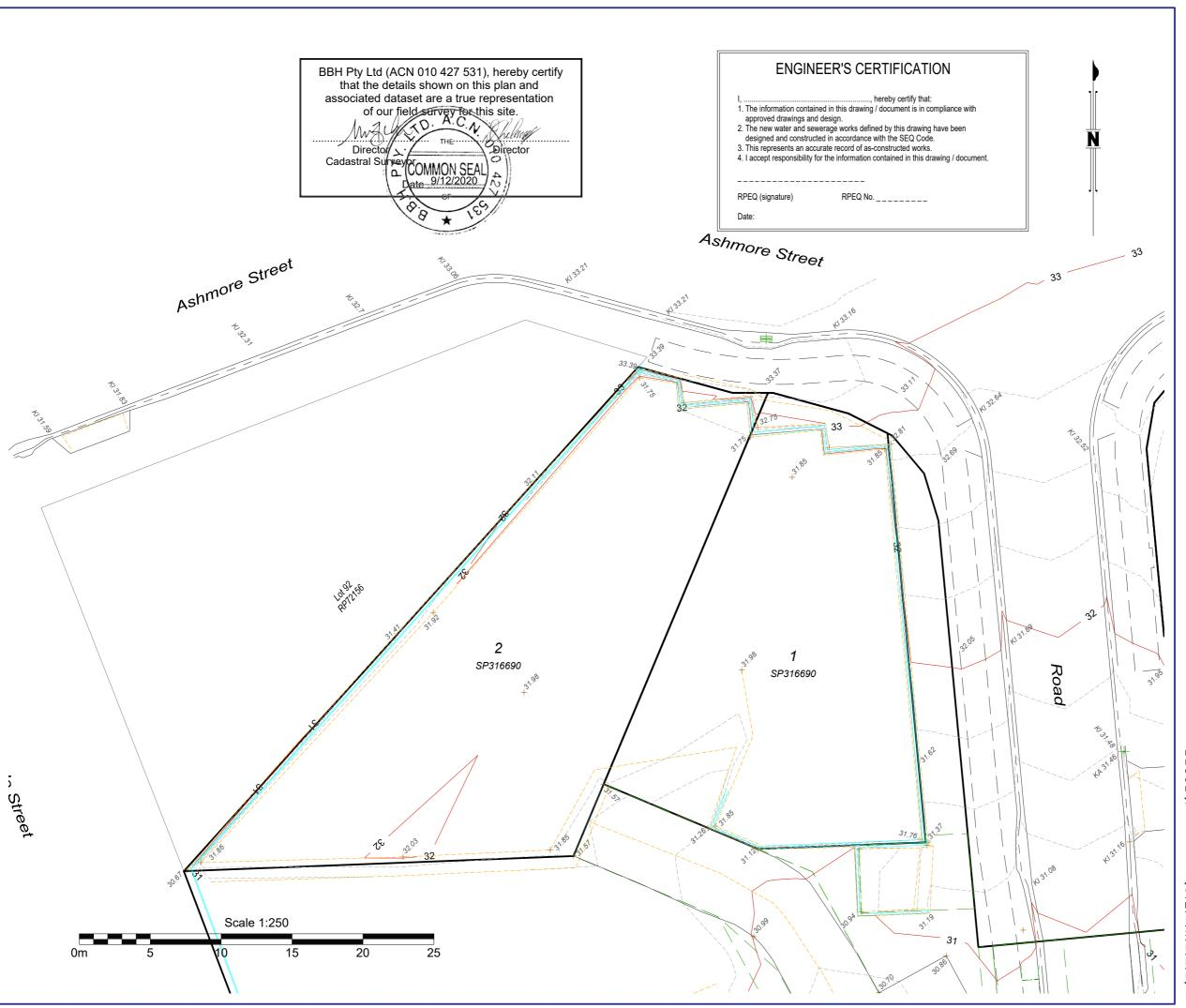
- 1. Drawn to scale on an A3 sheet.
- 3. All levels are in metres on the Australian Height Datum referred to PM106537- RL 29.906m AHD situated at McDowall Bridge, Everton Park
- 7. Field Survey Completed on 17/11/2020

Level datum: AHD Derived (PSM106537) Horiz datum: PLAN (IS220713)

Coord Origin: GNSS (Truncated MGA System to match Engineering design of GDA System: GDA94 Coordinate System: Plane 1:1

Meridian: + 0°00' IS220713

Client:	The Mirvac G	roup	
Locality:	Everton Park		
Local Gov:	Brisbane City	Council	
Surveyed By:	CTN	Approved:	BWM
Date Created:	09/12/20	Scale:	1:750
File Ref:			191518
Plan No:	191518	3_044_VER	Rev: <b>B</b>





Surveying, Town Planning & Spatial Services. GOLD COAST | BRISBANE | SUNSHINE COAST | IPSWICH

www.bennettandbennett.com.au

### NOTES:

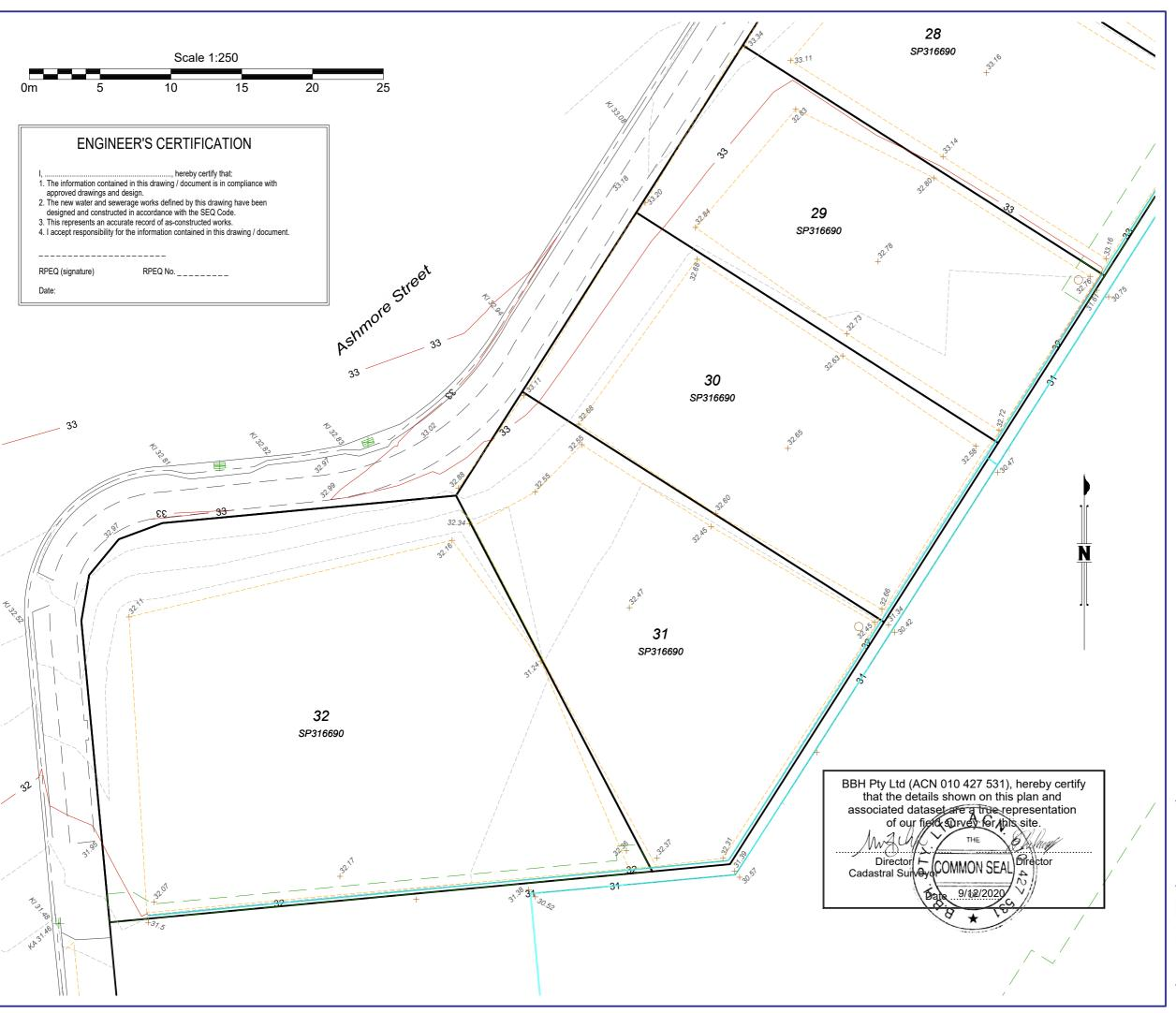
- 1. Drawn to scale on an A3 sheet.
- All levels are in metres on the Australian Height
   Datum referred to PM106537- RL 29.906m AHD situated at McDowall Bridge, Everton Park
  7. Field Survey Completed on 17/11/2020

Level datum: AHD Derived (PSM106537) Horiz datum: PLAN (IS220713)

Coord Origin: GNSS (Truncated MGA System to match Engineering design of GDA System: GDA94 Coordinate System: Plane 1:1

Meridian: + 0°00' IS220713

Client:	The Mirva	c Gr	oup		
Locality:	Everton Pa	ark			
Local Gov:	Brisbane City Council				
Surveyed By:	CTN		Approved	: B\	٧M
Date Created:	09/12/20		Scale:	1:2	250
File Ref:				191	518
Plan No:	191	518	_044_VER	Rev:	В
Page 2 of 5				,	А3





Surveying, Town Planning & Spatial Services. GOLD COAST | BRISBANE | SUNSHINE COAST | IPSWICH

www.bennettandbennett.com.au

#### NOTES:

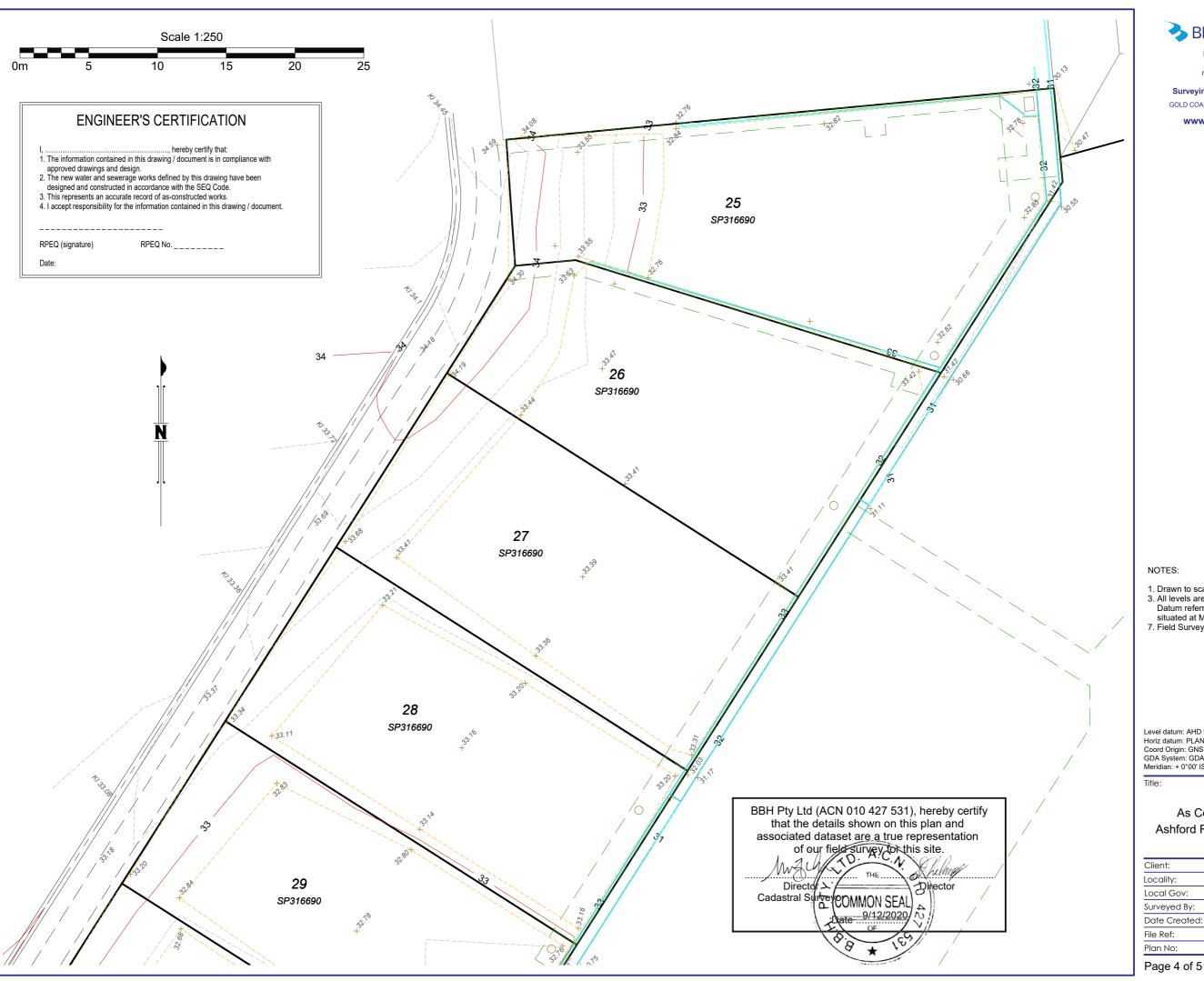
- 1. Drawn to scale on an A3 sheet.
- All levels are in metres on the Australian Height
   Datum referred to PM106537- RL 29.906m AHD situated at McDowall Bridge, Everton Park
  7. Field Survey Completed on 17/11/2020

Level datum: AHD Derived (PSM106537) Horiz datum: PLAN (IS220713)

Coord Origin: GNSS (Truncated MGA System to match Engineering design of GDA System: GDA94 Coordinate System: Plane 1:1

Meridian: + 0°00' IS220713

Client:	The Mirva	c Gr	oup		
Locality:	Everton Pa	ark			
Local Gov:	Brisbane City Council				
Surveyed By:	CTN		Approved	: B\	۸M
Date Created:	09/12/20		Scale:	1:	250
File Ref:				191	518
Plan No:	191	518	_044_VER	Rev:	В
Page 3 of 5					A3





Surveying, Town Planning & Spatial Services. GOLD COAST | BRISBANE | SUNSHINE COAST | IPSWICH

www.bennettandbennett.com.au

### NOTES:

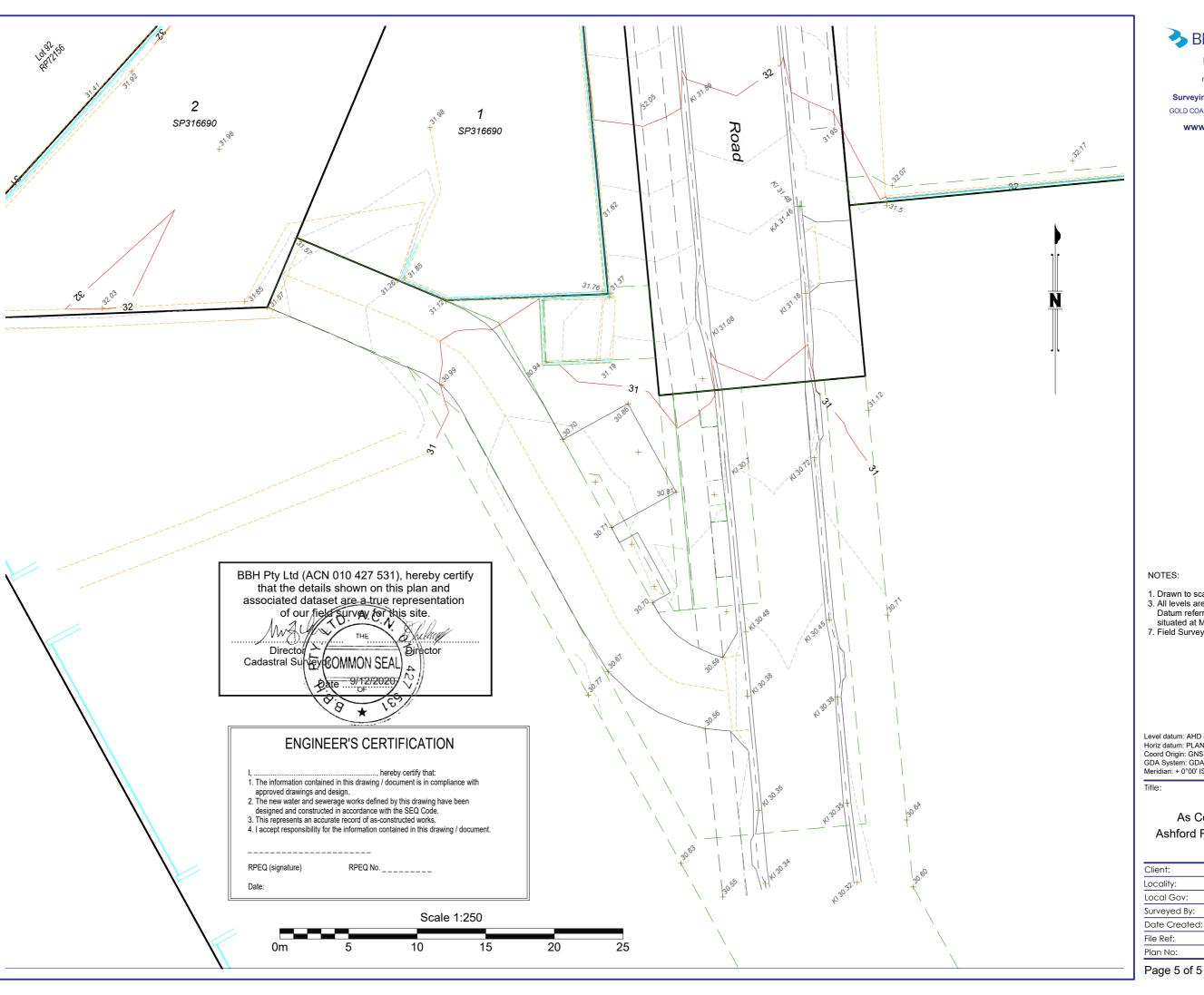
- 1. Drawn to scale on an A3 sheet.
- 3. All levels are in metres on the Australian Height Datum referred to PM106537- RL 29.906m AHD situated at McDowall Bridge, Everton Park
  7. Field Survey Completed on 17/11/2020

Level datum: AHD Derived (PSM106537) Horiz datum: PLAN (IS220713)

Coord Origin: GNSS (Truncated MGA System to match Engineering design of GDA System: GDA94 Coordinate System: Plane 1:1

Meridian: + 0°00' IS220713

lient:	The Mirvac G	oup	
ocality:	Everton Park		
ocal Gov:	Brisbane City 0	Council	
urveyed By:	CTN	Approved	: BWM
ate Created:	09/12/20	Scale:	1:250
ile Ref:			191518
lan No:	191518	_044_VER	Rev: <b>B</b>



# **→** BENNETT + BENNETT

PO Box 5021, GCMC QLD 9726 Ph: (07) 5631 8000 mail@bennettandbennett.com.au

Surveying, Town Planning & Spatial Services. GOLD COAST | BRISBANE | SUNSHINE COAST | IPSWICH

www.bennettandbennett.com.au

#### NOTES:

- 1. Drawn to scale on an A3 sheet.
- 3. All levels are in metres on the Australian Height Datum referred to PM106537- RL 29.906m AHD situated at McDowall Bridge, Everton Park
  7. Field Survey Completed on 17/11/2020

Level datum: AHD Derived (PSM106537) Horiz datum: PLAN (IS220713)

Coord Origin: GNSS (Truncated MGA System to match Engineering design of GDA System: GDA94 Coordinate System: Plane 1:1

Meridian: + 0°00' IS220713

Client:	The Mirvac G	roup	
Locality:	Everton Park		
Local Gov:	Brisbane City Council		
Surveyed By:	CTN	Approved:	BWM
Date Created:	09/12/20	Scale:	1:250
File Ref:			191518
Plan No:	191518	_044_VER	Rev: <b>B</b>